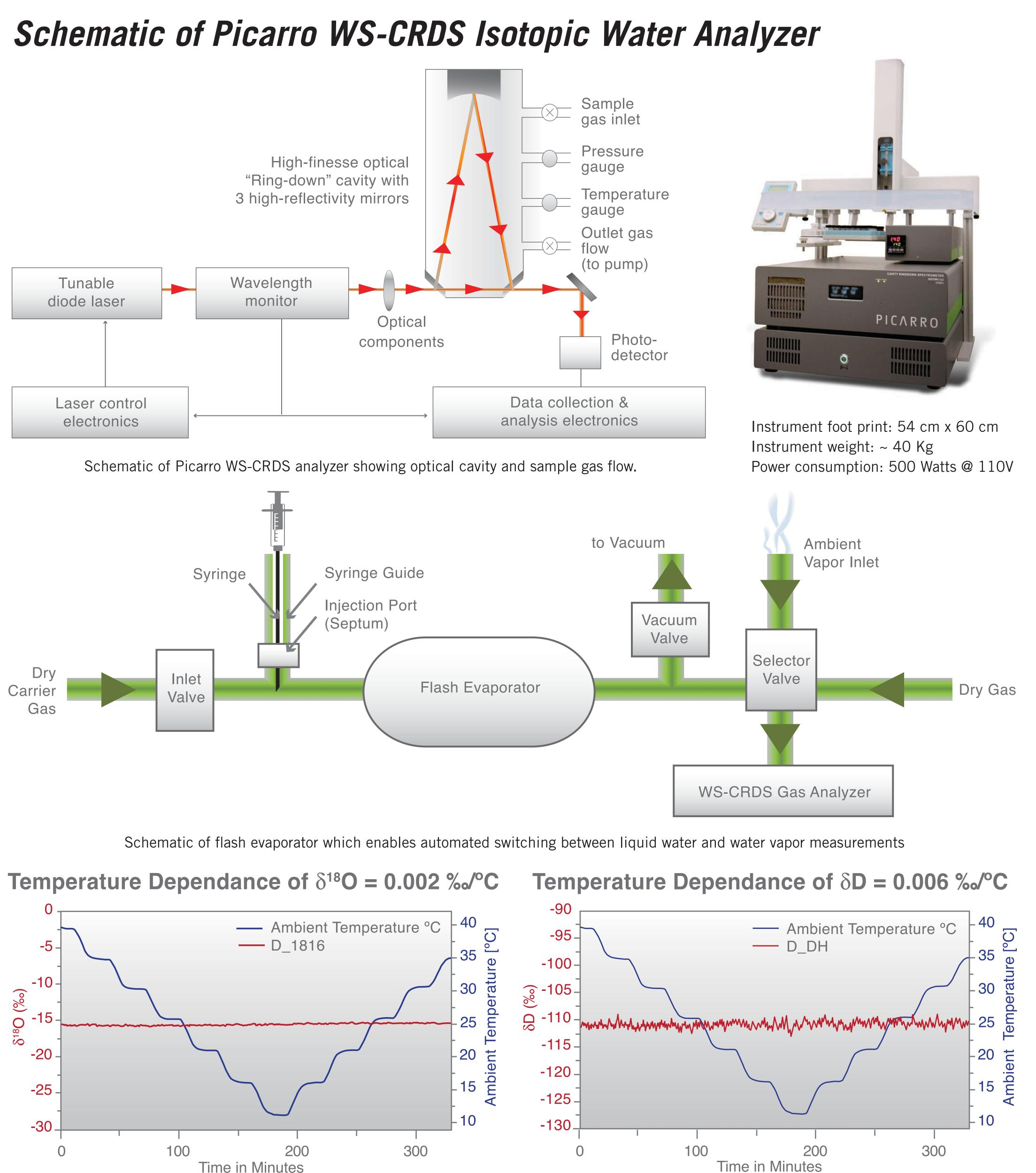
Capturing small-scale variations of water isotopes in ambient air and natural waters of California: Results of field measurements using Wavelength Scanned Cavity Ring-Down Spectroscopy

Priya Gupta¹, Michael E. Loik², Todd E. Dawson³, Gregor Hsiao¹, Randy Apodaca¹, Michael P. Hamilton³, Sharon J. Martinson², Iain Green¹, Michael Woelk¹

Abstract

Stable isotope analysis is a valuable tool for establishing links between ecology and hydrology. Measurements of stable isotopes in water vapor and liquid water are traditionally made with IRMS systems in core labs which preclude real-time field use. Recent advances in wavelength scanned cavity ring-down spectroscopy (WS-CRDS) have led to field-deployable instrumentation capable of making real-time high-throughput stable isotope measurements of water. Furthermore, the high precision of such instrumentation (typically < 0.2‰ for δ D and < 0.07‰ for δ ¹⁸O) allows for high-resolution measurements that enhance our understanding of the processes that govern natural variability in water isotopes.

This presentation demonstrates the results from two different applications of the Picarro isotopic water analyzer. First, the analyzer was used to measure vertical gradients in ambient water vapor isotopes at Blue Oak Ranch Reserve, CA. The Picarro analyzer was deployed with a novel, field-durable and automated calibration system that introduces liquid water standards, as vapor, without fractionation effects. The results show clear gradients in water vapor isotopes during cooler nighttime periods, which subsequently break-up during daytime warming. The second set of results show measurements of liquid water samples collected from three different watersheds at Mammoth Lakes, CA. The data are comprised of samples collected from thirty different locations including snow melt lakes, creeks and rain water. The isotopic measurements shed some light on the dominating hydrological phenomena which affect the isotopic content of the water. However, and more importantly, the data demonstrate a complex relationship between the hydrological cycle, volcanic activity and hot springs contributions, and illuminates the fact that a simple explanation involving fractionation along water courses is not sufficient.



¹Picarro, Inc., Sunnyvale, CA ²Environmental Studies Department and Sierra Nevada Aquatic Research Laboratory, University of California, Santa Cruz, CA ³Blue Oak Ranch Reserve, University of California Berkeley, San Jose, CA

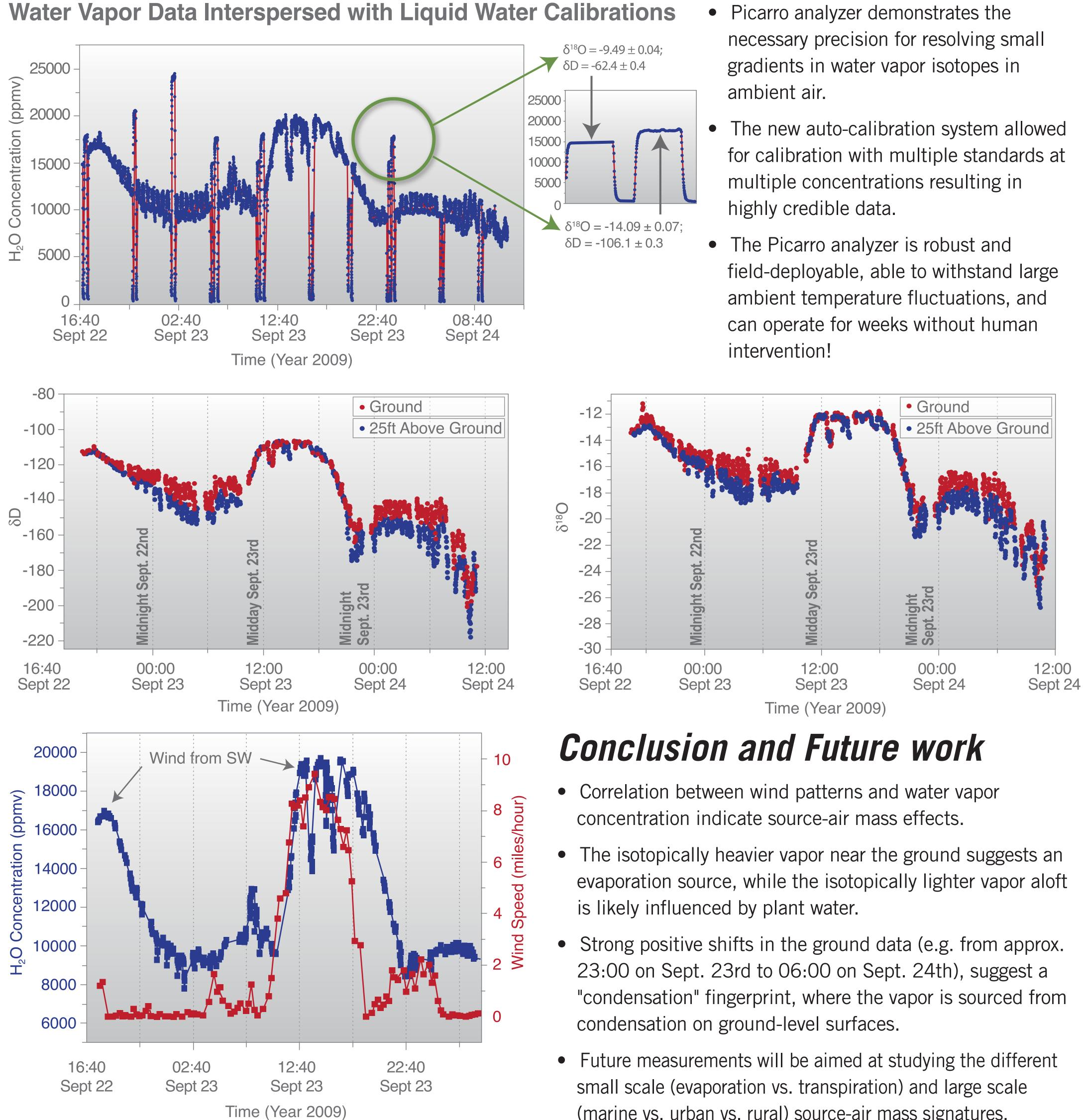
Measurements of Vertical Gradients of Water Vapor Isotopes at Blue Oak Ranch Reserve



vapor data from ground level source and elevated source every 15 minutes. Every few hours, liquid water standards were injected using syringe pumps and measured for 25 minutes to calibrate the water vapor measurements



Field-deployable Picarro Isotopic water vapor analyzer with robust automated liquid calibration module installed on the top floor of the barn



Vapor source at ~25 ft above ground level _____

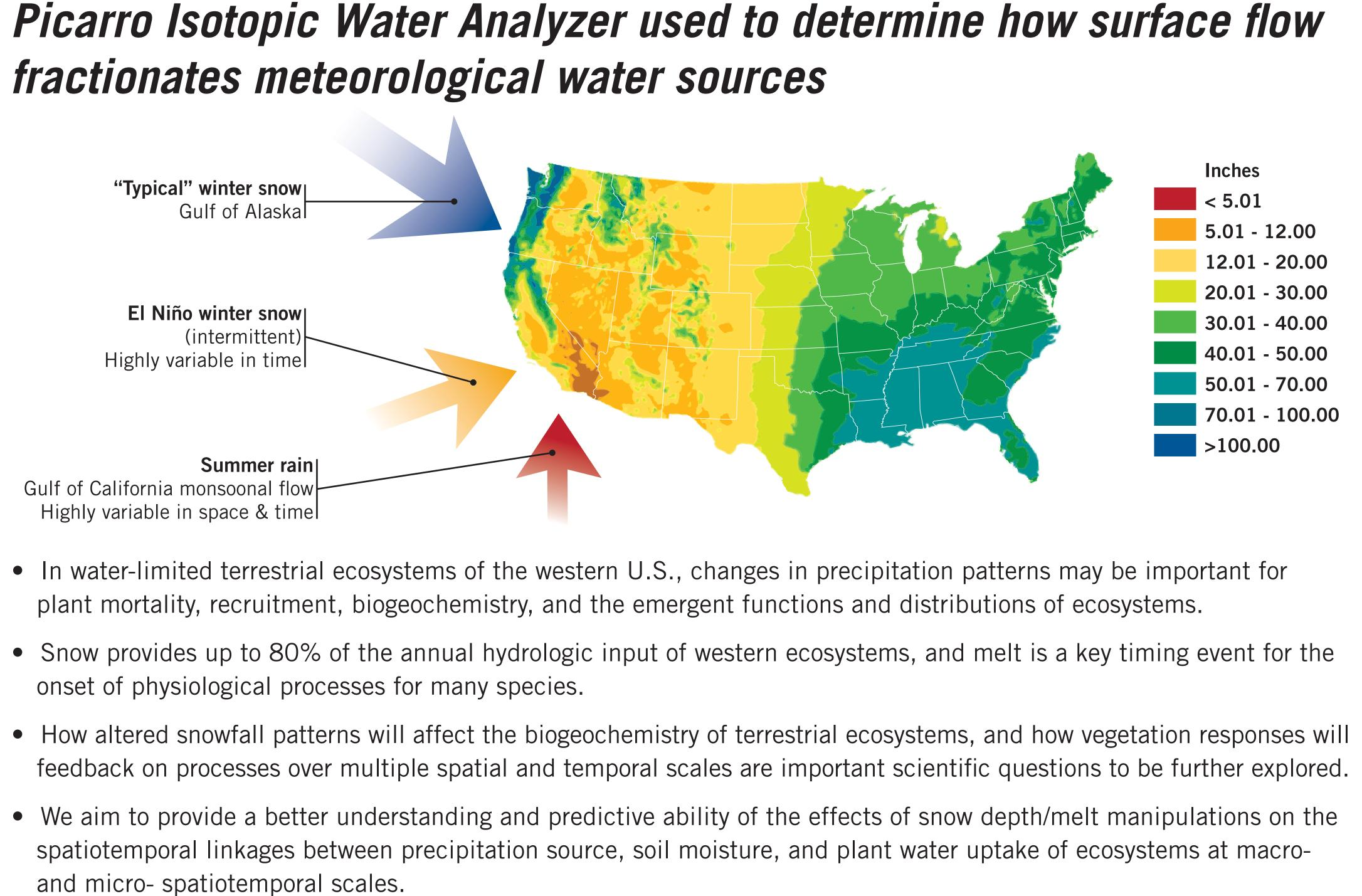
Vapor source at ground level —

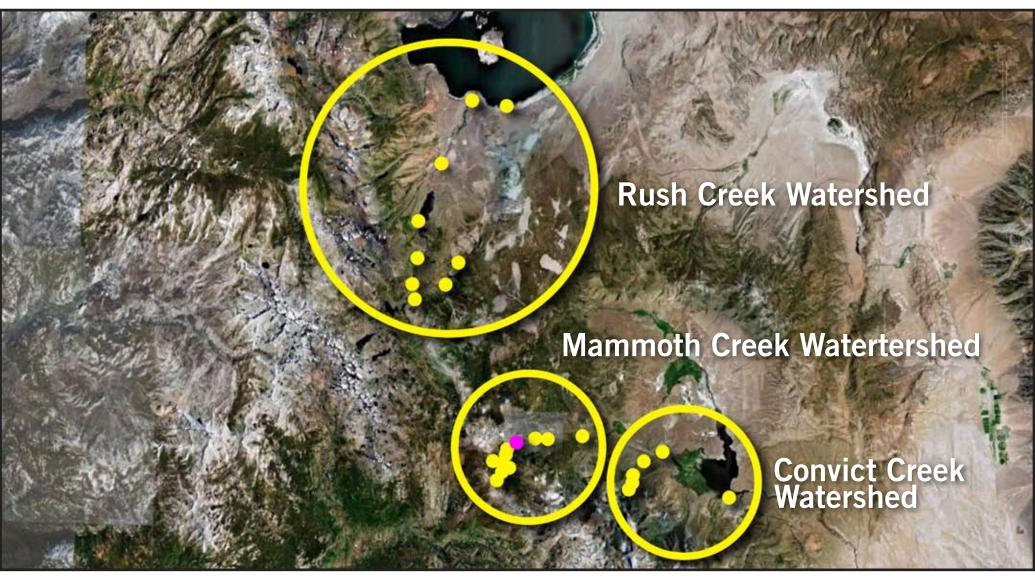




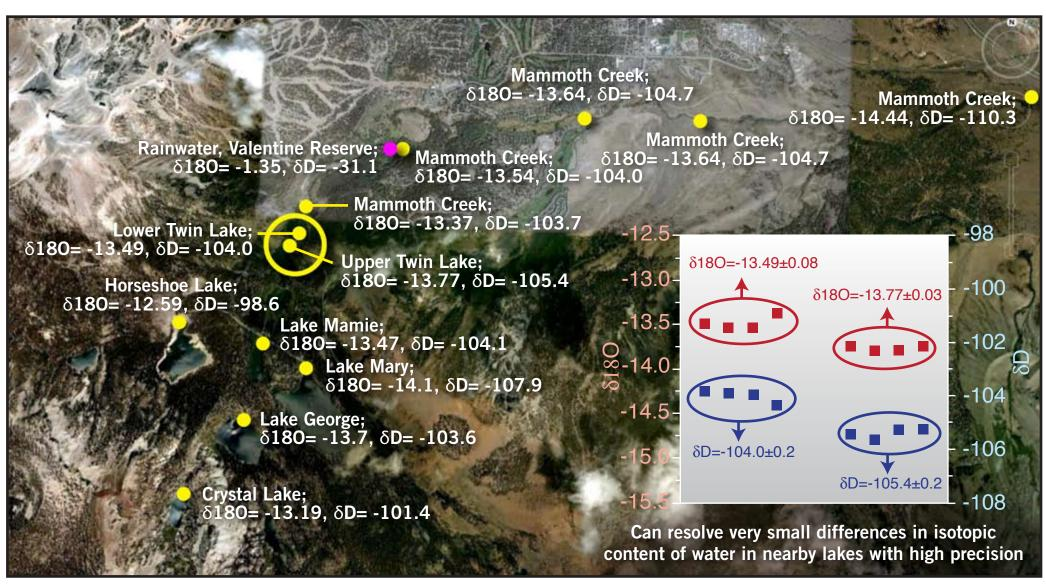


- (marine vs. urban vs. rural) source-air mass signatures.





Watersheds Sampled



Mammoth Creek Watershed: Isotopic measurements suggest significant evaporation from Horseshoe Lake. Intrusion of hot water from the magma chamber of the Long Valley Caldera may alter water isotopic signatures.

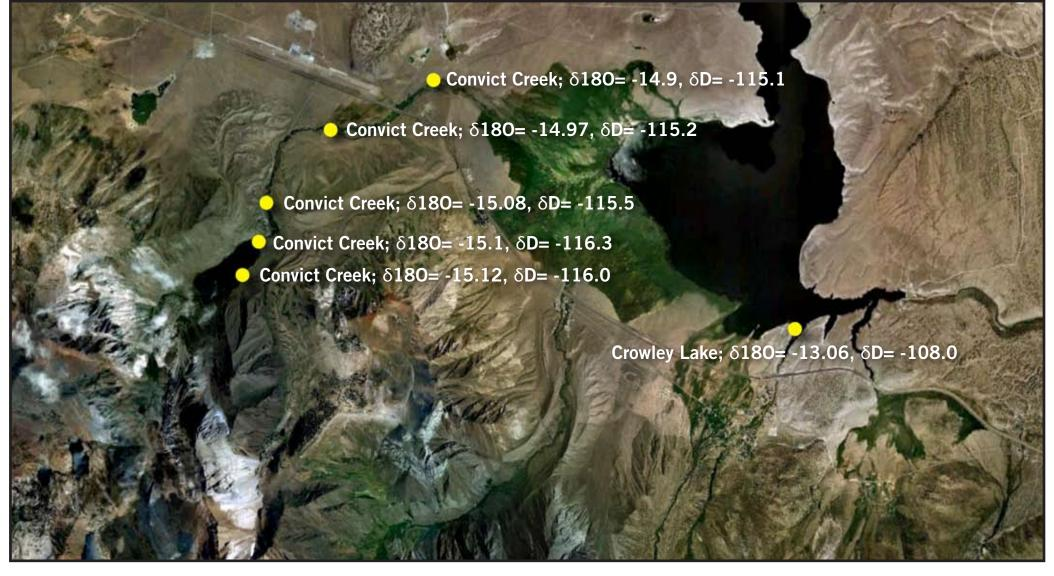
Conclusion and Future Work

- have contributed to the spatial complexity.
- streams affect plant water composition.

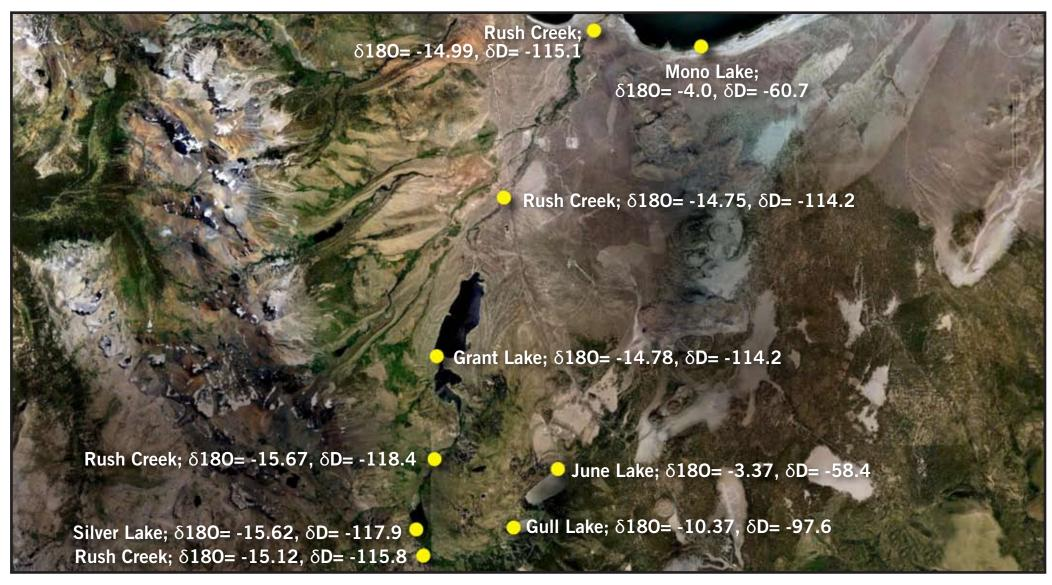
We would like to thank Jeff Wilcox for his assistance with the set up at BORR.



• The specific goal of this preliminary study was to better understand spatial variation in the fractionation of surface water stable isotopes in effluent streams in an arid shrubland. Spatial patterns will help interpret ongoing water sourcing efforts.



Convict Creek Watershed: Water fractionates due to evaporation as it flows along the short watershed from Convict Lake to Crowley Lake



Rush Creek Watershed: Measurements indicate significant evaporation from June, Mono and Gull Lakes. The Mono Lake signature may also be affected by lake's mixing regimes, the unique chemistry (high levels of carbonates, sulfates, boron and potassium), and aquatic ecosystem feedbacks on water chemistry.

• Deuterium and Oxygen isotope fractionation along watercourses was not as large as initially hypothesized.

• Spatial patterns were more complex than a simple linear fractionation along watercourses.

• Volcanic activity in Mammoth Creek, CO_2 vents in some lakes, and the unique biogeochemistry of Mono Lake appear to

• Future measurements of vegetation water sources in this region will need to consider how the spatial pattern of effluent